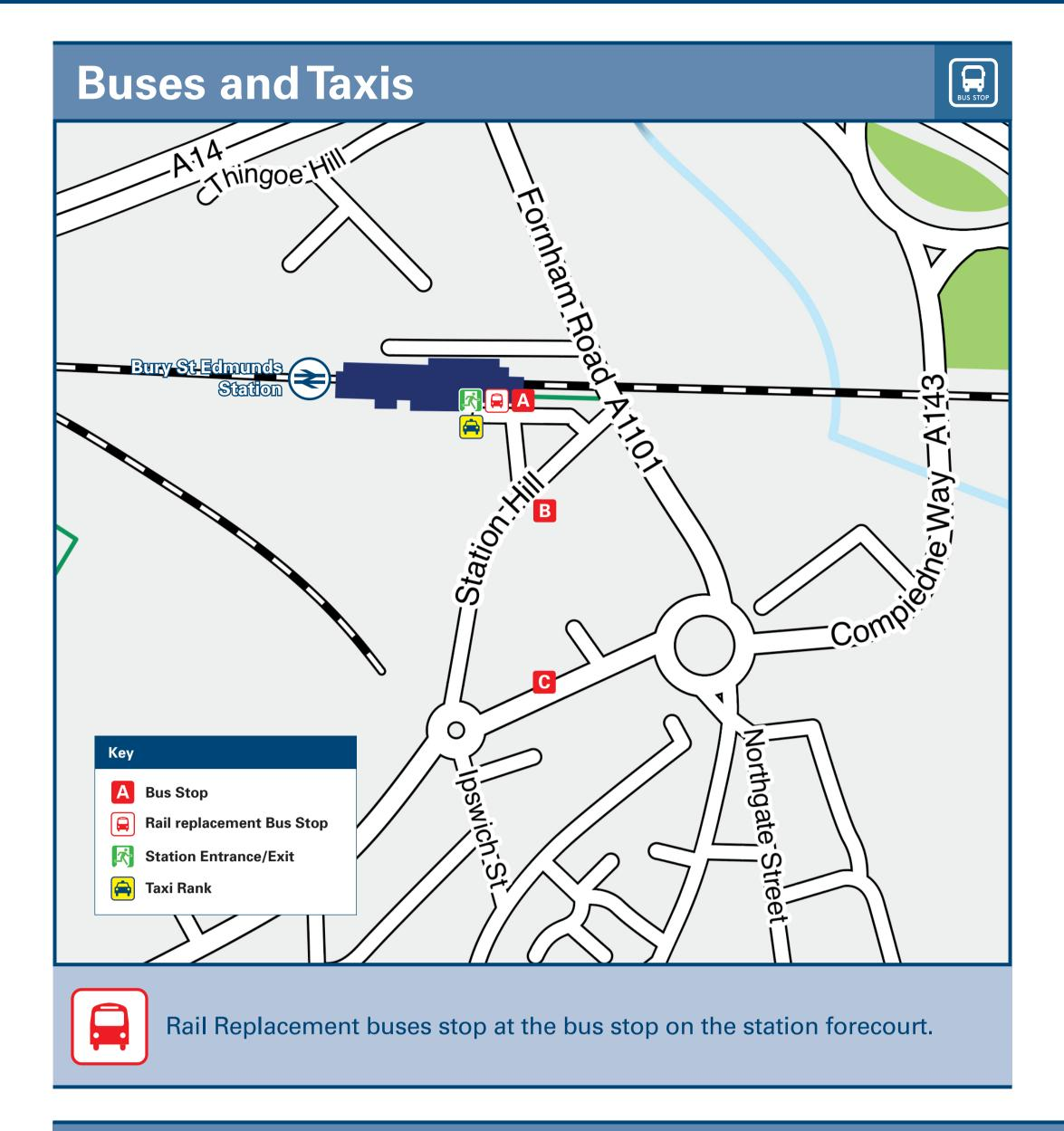
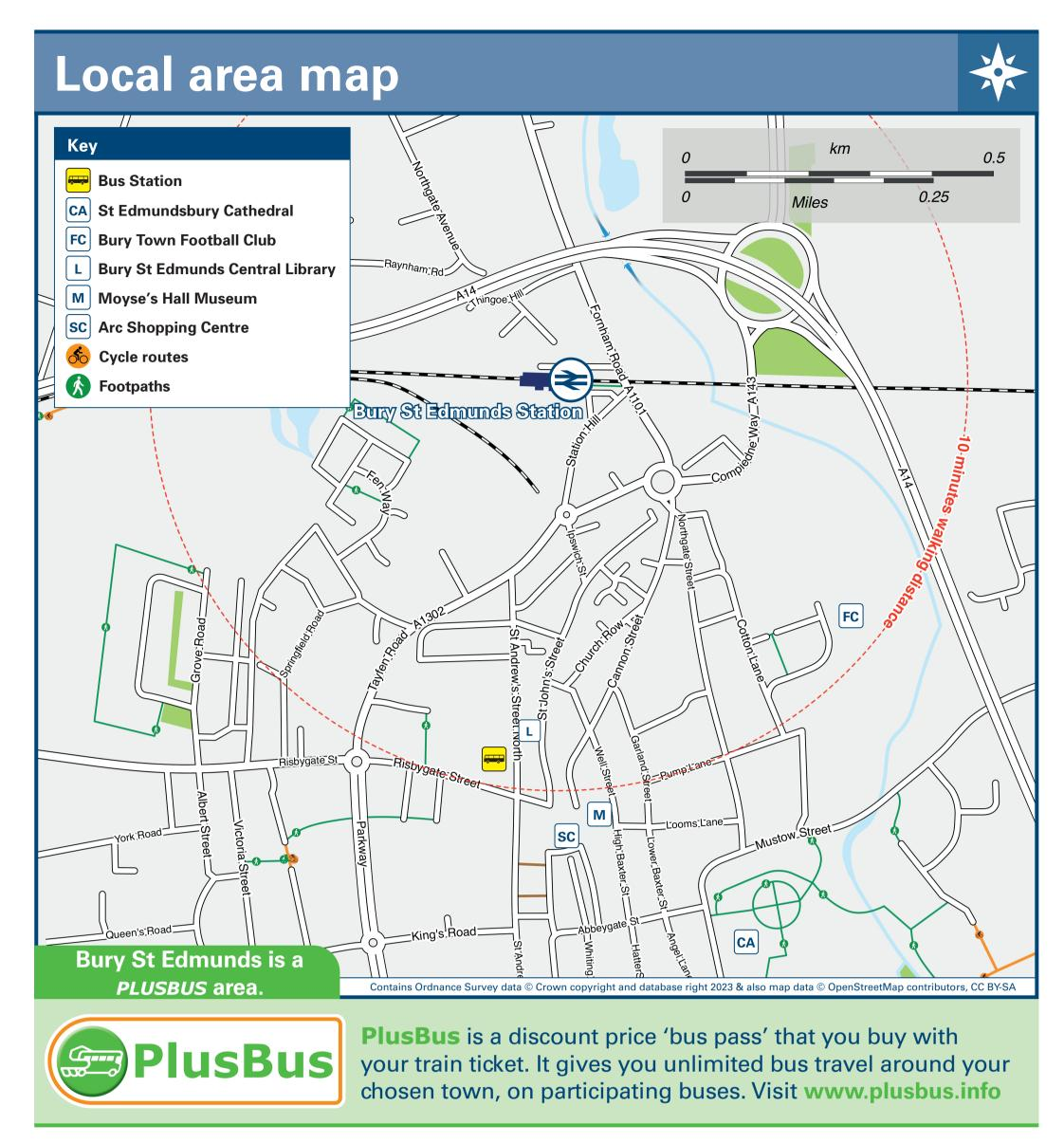


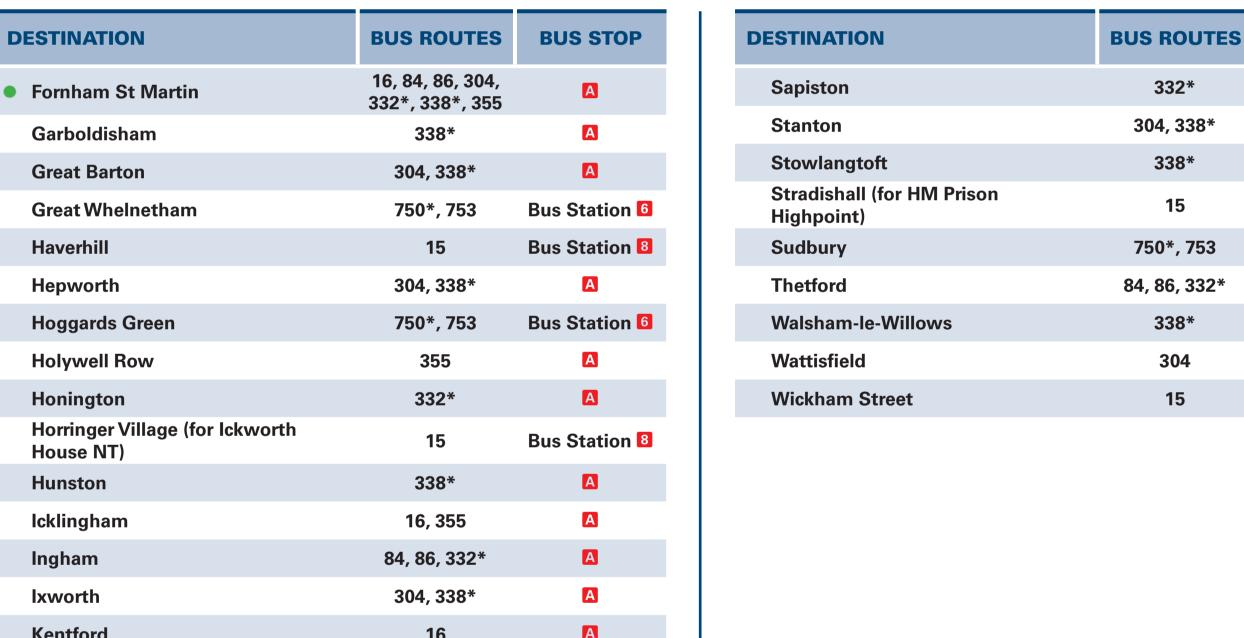
## Bury St Edmunds Station

## Onward Travel Information





## Main destinations by bus (Data correct at August 2023)



| DESTINATION                                   | <b>BUS ROUTES</b>                             | BUS STOP                           |
|---|---|------------------------------------|
| Badwell Ash                                   | 338*  | A                                  |
| Bardwell                                      | 304   | A                                  |
| Barnham                                       | 84, 86  | A                                  |
| Barningham                                    | 338*  | A                                  |
| Barrow  | 312*  | Bus Station 8                      |
| Botesdale                                     | 304   | A                                  |
| Brandon                                       | 86  | A                                  |
|   | 10 minutes wall this Station (see             | k (approx.) from<br>Local area map |
| <ul><li>- Bus Station/Town Centre #</li></ul> | 355   | A                                  |
|   | "Breeze 1",<br>16, 84, 86, 304,<br>332*, 338* | В                                  |
| - Horringer Court                             | 15, M88*                                      | Bus Station 8                      |
| <ul><li>- Howard Estate</li></ul>             | M44, M55*                                     | A                                  |
| <ul><li>- Mildenhall Road Estate</li></ul>    | M44, M55*                                     | A                                  |
| <ul><li>- Moreton Hall Estate</li></ul>       | M33   | C                                  |
| <ul><li>- Nowton Estate</li></ul>             | "Breeze 1"<br>750*, 753, M11,<br>M22          | Bus Station 6                      |
| - Priors Estate                               | M88*  | Bus Station 1                      |
| <ul> <li>- Westley Estate</li> </ul>          | M88*  | Bus Station 1                      |
| - West Suffolk Hospital                       | "Breeze 1", 84,<br>86                         | В                                  |
| - Woot Gallon Hoopital                        | M22   | Bus Station 11                     |
| Chedburgh                                     | 15  | Bus Station 8                      |
| Chevington                                    | 15  | Bus Station 8                      |
| Fornham All Saints                            | 16, 355                                       | A                                  |
| Fornham St Genevieve                          | 16, 84, 86, 332*,<br>355                      | A                                  |

|                    | ickinigham       | 10, 333      |               |
|--------------------|------------------|--------------|---------------|
|                    | Ingham           | 84, 86, 332* | A             |
|                    | lxworth          | 304, 338*    | A             |
|                    | Kentford         | 16           | A             |
|                    | Lackford         | 16, 355      | A             |
|                    | Lavenham         | 753          | Bus Station 6 |
|                    | Little Saxham    | 312*         | Bus Station 8 |
|                    | Long Melford     | 750*, 753    | Bus Station 6 |
|                    | Mildenhall       | 16, 355      | A             |
| Newmarket <b>⊕</b> | Diameter autor 6 | 16           | A             |
|                    | Newmarket 😂      | 312*         | Bus Station 8 |
|                    | Pakenham         | 338*         | A             |
|                    | Red Lodge        | 16           | A             |
|                    | Rickinghall      | 304          | A             |
|                    |                  |              |               |

| For bus times and days of operation please see bus stop timetables or contact Traveline.   |
|--|
| Plusbus tickets are valid only within the Bury St Edmunds Plusbus zone on Stephensons of Essex buses including routes: "Breeze 1, 15 and 16. |
| Direct trains operate to this destination from this station.   |

# Additional buses operate from Bury St Edmunds Bus Station to other local villages

\* Bus routes 312, 332, 338, 750, M55 & M88 run limited Mondays to Saturdays services, only. No Sunday services. PLUSBUS destination, please see below for details.

Taxis

Bury St Edmunds station is served by a taxi rank or a cab office. Check availability before travelling, and pre-book if necessary. Please consider using the following local operators: (Inclusion of this number doesn't represent any endorsement of the taxi firm)

A1 Cars 01284 766 777 **Getaway Cars Ltd** 01284 701 999

Notes

First Stop Travel 01284 766 766

## Further information about all onward travel

Local Cycle Info **NextBuses**..mobi Download on the App Store **National Cycle Info Bus Times PlusBus PlusBus** www.suffolkonboard.com/cycle sustrans.org.uk Find the bus times for your stop. plusbus.info www.traveline.info displays at bus traveline 0871 200 22 33 Search for a bus stop by entering a postcode, street & town or a stop Sustrans is the UK's leading sustainable transport charity. For more information about cycle routes. A discount price 'bus pass' that you buy with your train ticket. It gives you unlimited bus travel around your chosen town, on participating

|          | Dail |       |
|----------|------|-------|
| Vational | nall | uines |
|          |      |       |

Online **NRE App Social Media Alert Me Contact Centre PlusBike** nationalrail.co.uk **Free National Rail Enquiries app** facebook.com/nationalraileng You can sign up to Alert Me messages on the National nationalrail.co.uk/plusbike 03457 48 49 50 Rail Enquiries website where you can receive train and for iOS and Android For more information. Calls cost no more than calls to geographic numbers platform notifications directly to your smart phone. @nationalraileng (01 or 02) and may be recorded. nationalrail.co.uk/alertme







4

**BUS STOP** 

Α

**Bus Station** 8

**Bus Station** 6

Α

**Bus Station** 8

332\*

304, 338\*

338\*

15

750\*, 753

84, 86, 332\*

338\*

304

15