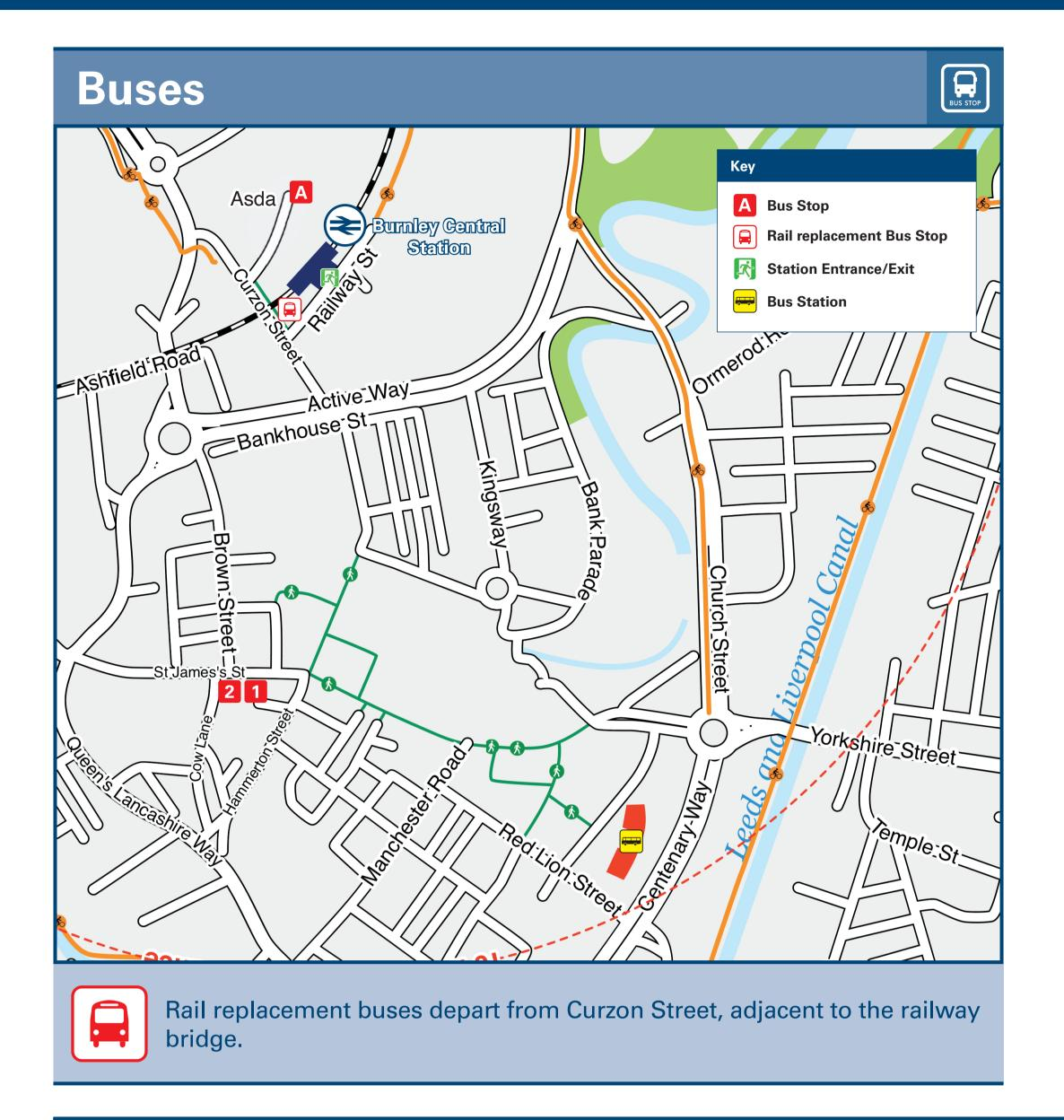
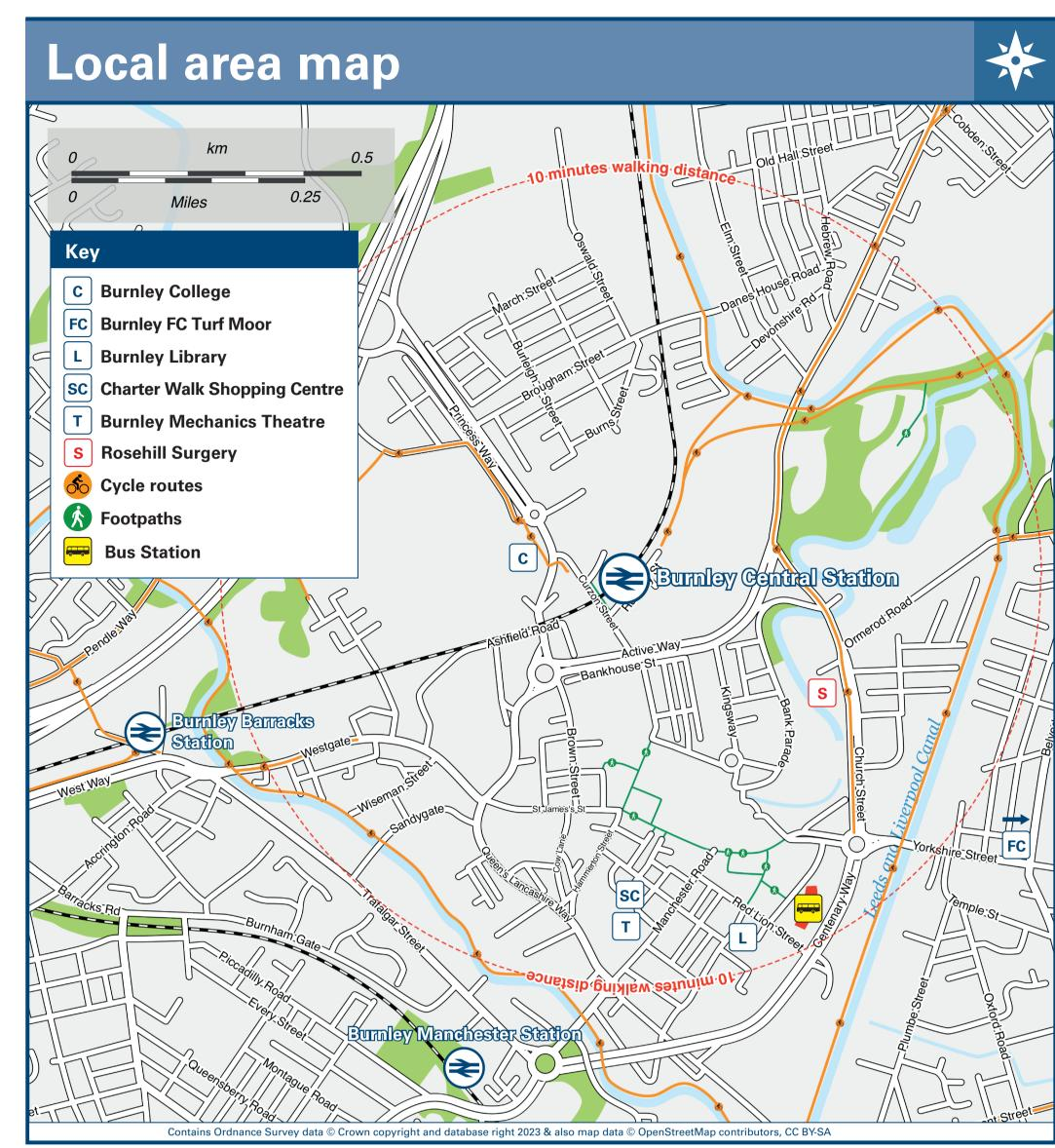
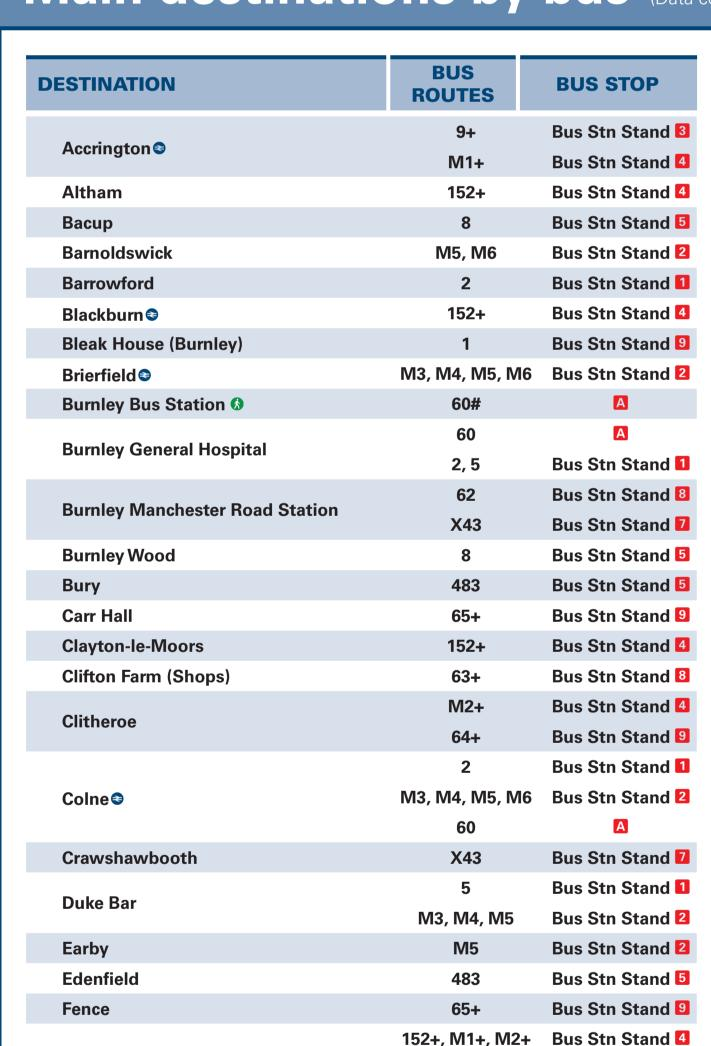
Burnley Central Station

Onward Travel Information





Main destinations by bus (Data correct at September 2023)



DESTINATION	BUS ROUTES	BUS STOP
Hapton⊜	9+	Bus Stn Stand 3
	M1+	Bus Stn Stand 4
Harle Syke	5	Bus Stn Stand 1
Higham	65+	Bus Stn Stand 9
Higherford	2	Bus Stn Stand 1
Huncoat€	9+	Bus Stn Stand
	M1+	Bus Stn Stand 4
Keighley	M4	Bus Stn Stand 2
Kibble Bank	2, 2A	Bus Stn Stand
Lakeland Way	63+	Bus Stn Stand 8
Laneshaw Bridge	M4+	Bus Stn Stand 2
Lower House	64+, 65+	Bus Stn Stand 🛭
Manchester€	X43	Bus Stn Stand
Marsden Cross	2, 2A	Bus Stn Stand
	60	A
Marsden Park	60	A
	2, 2A	Bus Stn Stand 🛚
Nelson⊜	M3, M4, M5, M6	Bus Stn Stand 2
	60	A
	65(via Padiham)+	Bus Stn Stand
Network 65 Business Park	9+	Bus Stn Stand
Padiham	152+, M1+, M2+	Bus Stn Stand
	64+, 65+	Bus Stn Stand 🛭
Pike Hill	3, 4	Bus Stn Stand 6
	591, 592	Bus Stn Stand
Preston€	152+	Bus Stn Stand
Prestwich	X43	Bus Stn Stand
Rawtenstall	483(via Water- foot)	Bus Stn Stand 5
	X43(Direct)	Bus Stn Stand
Read	M2+	Bus Stn Stand 4
D II /O I D IV	RAO RAA RAE RAC	David Charles I
Reedley (Colne Road)	M3, M4, M5, M6	Bus Stn Stand 2

DESTINATION	BUS ROUTES	BUS STOP
Rishton€	152+	Bus Stn Stand
	5+	Bus Stn Stand
Rose Grove €	64+, 65+	Bus Stn Stand
Rose Hill (Burnley)	62+	Bus Stn Stand
	X43	Bus Stn Stand
Rossendale Road	1	Bus Stn Stand
Sabden	64+	Bus Stn Stand
Skipton	M6	Bus Stn Stand
Stoops Estate	1	Bus Stn Stand
Summit (Manchester Road Burnley)	X43	Bus Stn Stand
Thornton-in-Craven	M6	Bus Stn Stand 2
Towneley Hall Gates	8, 483	Bus Stn Stand
Trawden	M3	Bus Stn Stand 2
Waterfoot	8, 483	Bus Stn Stand
VA/II - II	M2+	Bus Stn Stand
Whalley	64+	Bus Stn Stand
Wheatley Lane	65+	Bus Stn Stand
14.0.1.	152+, M1+, M2+	Bus Stn Stand
Whitegate	64+, 65+	Bus Stn Stand
Worsthorne	4	Bus Stn Stand 6
Notes		
For bus times and days of operation please timetables or contact Traveline 0871 200 22 Direct trains operate to this destination to	2 33.	station
 Change trains at Blackburn for Manches 		
(3) It's a 15 minutes walk from this station to walking route.		, see maps for
# Bus route 60 operates from ASDA, stop { station, Burnley bound buses only.	A} on the Buses map	to Burnley bus
+ This service also calls at Burnley St Jame map.	es Street stops {1} or	(2) on the Buses

Taxis

Burnley Central station has no taxi rank or cab office. Advance booking is essential, please consider using the following local operators: (Inclusion of this number doesn't represent any endorsement of the taxi firm)

Bus Stn Stand 9

152+, M1+, M2+

64+, 65+

NRE App

for iOS and Android

Burnley Crown Taxis 01282 455 555

Royal Taxis 01282 426 499 **Town Taxis** 01282 838 882.

Further information about all onward travel

Local Cycle Info burnley.gov.uk For more information about cycle routes.

Gawthprpe Hall (Padiham)

National Cycle Info sustrans.org.uk

Free National Rail Enquiries app

Sustrans is the UK's leading sustainable transport charity.

Bus Times displays at bus

www.traveline.info traveline 0871 200 22 33

NextBuses..mobi

Download on the App Store Find the bus times for your stop. Search for a bus stop by entering a postcode, street & town or a stop

PlusBus plusbus.info

For more information.

National Rail Enquiries

Online nationalrail.co.uk **Social Media**

f facebook.com/nationalraileng @nationalraileng

Alert Me

You can sign up to Alert Me messages on the National Rail Enquiries website where you can receive train and platform notifications directly to your smart phone. nationalrail.co.uk/alertme

Contact Centre

(01 or 02) and may be recorded.

03457 48 49 50 Calls cost no more than calls to geographic numbers

PlusBike nationalrail.co.uk/plusbike

A discount price 'bus pass' that you buy with your train ticket. It gives you unlimited bus travel around your chosen town, on participating







PlusBus

4

This poster shows details of popular destinations and main, frequent bus routes. Additional services may run, so please check with Traveline or see posters at local bus stops. Whilst considerable care has been taken to ensure the information contained on this poster is correct and accurate, National Rail cannot accept responsibility for any loss or inconvenience caused by any errors or omissions, or for loss, damage, injury or inconvenience relating to the cancellation, alteration, delay or diversion of a service. For any feedback, please e-mail comments@onwardtravelposters.com